

# **Konstanz-Villingen**

Schwarzwaldbahn-Hochrheinbahn



compatible with Train Simulator 2016/2017



## **Contents**

Contents	
1 Information	2
1.1 The Route	2
1.2 The Route in Train Simulator	7
1.3 Route map overview	7
2 Rolling Stock	8
3 Scenarios	11
3.1 Container to Singen	11
3.2 Regional express train to Offenburg	11
3.3 Regional train to Konstanz	11
3.4 Freight to Villingen	11
3.5 Rescue service	11
3.6 Interregio Express to Konstanz	11
4 Requirements	12
4.1 System requirements	12
5 Key commands for rolling stock	12
C Cuadita	12

### 1 Information

#### 1.1 The Route

From Villingen in the Brigachtal along the Danube up to Konstanz at Lake Constance, leaves us this striking line, which is on the one hand a section of the Hochrheinbahn (Line 4000) and on the other hand a section of the Badische Schwarzwaldbahn (Line 4250).



With a length of over 90 kilometers, the route leads us first along the Brigach, which passes its way partly subterranean and partly in deep furrows through the Black Forest, until it forms in Donaueschingen, together with the Breg and the Danube. Here in Donaueschingen the saying 'Where Brigach an Breg bring the Danube to its way' has its origin.




From this point, we leave the Black Forest and follow the Danube through sweeping, wide, scenic meadows formed by the meanders in the river, whose rocky mountains are reminiscent of the Black Forest.



We reach Immendingen, for the last time we cross the Danube and crest the ascending slope at the Donauversickerung. Last one makes, per the season, the Danube by subterranean infiltration to a Rhine-conflux.



At the highest point of the route at Hattingen, firstly the Möhringer Tunnel leads us across the European watershed (Black Sea/North Sea) and further past the abandoned Hattingen train station. Two-winged semaphore signals are indicating, that Hattingen has had way more points in the past than nowadays.



The 900-meter-long Hattingen Tunnel leads us now in the Hegau. The following valley with a long-drawn-out slope up to Engen cannot hide its romantic Black Forest flair. There are great structural walls and there's a railroad embankment along the railway, which is a masterpiece in terms of railroad alignment that had to be built to achieve the challenging valley route. The valley's never-ending slope gradually ends with another striking building, the Talbach-Brücke of the Bundesautobahn A81. Next stop Engen.



We're passing the Welschingen-Neuhausen station and go by the Hohenkrähen, one of the numerous volcanic cones of the Hegau. The castle ruins are used for charitable reasons nowadays. A short time later, the Hohentwiel marks the doorway to Singen with a castle ruin as well. The part of the Black Forest Railroad ends here. Now we are located on the Hochrheinbahn.



The Hochrheinbahn coming from Basel comes up against us in Singen. It passes industrial areas and buildings of well-known companies as it leads down the slope up to 160 kilometers/hour, which leads us directly to the Lake Constance at Radolfzell.



Radolfzell's water front, formed by tourism, is in striking distance to the railroad and allows the train driver a nice view on the lake as well.



Along the waterside, past sweeping fields and reed scenery, randomly broken up by small villages, we approach Konstanz.

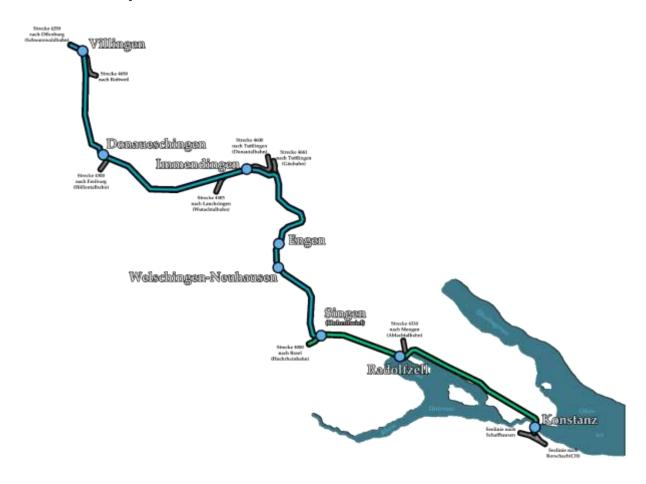


Through populated areas we reach Konstanz-Petershausen. From now on the line is single-track. On the Rheinbrücke Konstanz we cross the maiden Rhine and reach the station of Konstanz. Here, directly at the borders to Switzerland, our journey ends. Exit to the right in the direction of travel!

#### 1.2 The Route in Train Simulator

- o Focused period about 1998-2002
- 90 km Route length (314 km track work length)
- Originally replicated 25 Stations
- Originally replicated landscapes with many little details
- Thousands if individual created 3D models
- Opulent vegetation with own creations of 2D and 3D models
- o Extensive night-time illumination, wonderful winter and autumn landscape
- High detailed prototypical catenary
- High level track work at the limits of Train Simulator incl. handmade rounded gradient changes and super elevation with prototypical ramps for a smooth run over the whole route
- 4 signal systems with prototypical function (H/V, KS, Semaphore, SBB)
- o Delivered rolling stock: BR189, BR111, DABz Dosto, ABn Regio, some Freight wagons
- 6 career scenarios
- Different starting locations for quick drive (decorated with AI traffic and loose consists)

#### 1.3 Route map overview



# 2 Rolling Stock

There is some rolling stock delivered with the route to fill in the scenarios. These are the following:



BR189 DB traffic red



DB BR111 traffic red



DBbzf double deck DVT traffic red



DABz double deck coach traffic red



DBz double deck coach traffic red




DB Regio ABn "Silberling" traffic red



DB Regio Bn "Silberling" traffic red



Hbins292 (Random Skin)



Kijls (Random Skin)



KKW



Sdggmrss (Random Skin)



Taehms (Random Skin)

### 3 Scenarios

#### 3.1 Containers to Singen

Daytime: 15:12

Weather: Summer, clear Player train: BR189 Difficulty: Intermediate Duration: 50 minutes

Description: Take a small container train from Villingen to Singen.

#### 3.2 Regional express train to Offenburg

Daytime: 9:17

Weather: Winter, cloudy Player train: DBbzf control car

Difficulty: Hard

Duration: 70 minutes

Description: Take over a regional express train at Konstanz and bring it to Villingen.

#### 3.3 Regional train to Konstanz

Daytime: 20:28

Weather: Autumn, rain Player train: BR111 Difficulty: Intermediate Duration: 65 minutes

Description: Drive a commuter train on this early rainy morning run from Engen to Konstanz.

#### 3.4 Freight to Villingen

Daytime: 7:41

Weather: Winter, cloudy, snowing

Player train: BR189 Difficulty: Very hard Duration: 65 Minutes

Description: Drive a mixed freight train on a snowy winter morning from Singen to Villingen.

#### 3.5 A Helping Hand

Daytime: 14:55

Weather: Summer, cloudy

Player train: BR111 Difficulty: Intermediate Duration: 45 minutes

Description: You need to catch up a regional train from Immendingen which has some

problems and bring it back to Villingen.

#### 3.6 Interregio Express to Konstanz

Daytime: 15:09

Weather: Spring, overcast

Player train: BR111 Difficulty: Intermediate Duration: 70 minutes

Description: On a nice spring afternoon, you will bring an Interregio Express train to

Konstanz.

## **4 Requirements**

#### **4.1 System requirements**

#### System:

**OS**: Windows Vista or later (64bit recommended)

CPU: DualCore with minimum 3,3Ghz, QuadCore with 4Ghz or higher recommended

RAM: Minimum 4 GB, 8 GB recommended

GPU: Minimum 512MB VRam and Pixelshader 3.0, Nvidia GTX970 or higher recommended

**HDD**: 2.5GB

# **5 Key commands for rolling stock**

Description	Additional Key	Taste
Pantograph		Р
Main circuit		Z
Regulator		A / D
Reverser		W/S
Traction motor blowers (BR111)	Shift / Ctrl	F
Train brake		;/′
Dynamic brake		>
Loco brake		[/]
Handbrake		/
Emergency brake		Backspace (←)
Sander		X
SIFA on / off (BR111 only)	Shift	NumpadEnter
SIFA reset (BR111 only)		NumpadEnter
PZB on / off (BR111 only)	Ctrl	NumpadEnter
PZB train mode	Ctrl+Shift	NumpadEnter
PZB acknowledge		Page Down
PZB Free (BR111 only)		End
PZB Command 40 (BR111 only)		Del
Horn 1		Space
Horn 2		В
Wipers	(Ctrl)	V
Cab light and desk light	(Ctrl)	L
Destination board selection up		0 (Zero)
Destination board selection down	Shift	0 (Zero)

### **6 Credits**

#### Assets:

Jakob Skov, Stefan Verjee-Lorenz, Kevin Proft (PAD-Labs), Enrico Heinl, Heiko Müller

#### Route design:

Jakob Skov, Stefan Verjee-Lorenz, Axel Wolf

#### Track layout and signals:

Axel Wolf, Mathias Gundlach (and Signal team)

#### Scenarios:

Kevin Warum, Marcel Thomas Kühne

#### Beta testers:

Michael Krause, Axel Wolf, Kevin Warum, Matthias Gose, Marcel Thomas Kühne and further

#### Misc.:

Tobias Öchsle (Photos), Frank Poddig (Screenshots), Matthias Jattiot, Andreas Hackenjos

We are thankful to all of you who were involved.

Your virtualRailroads Team support@virtual-railroads.de